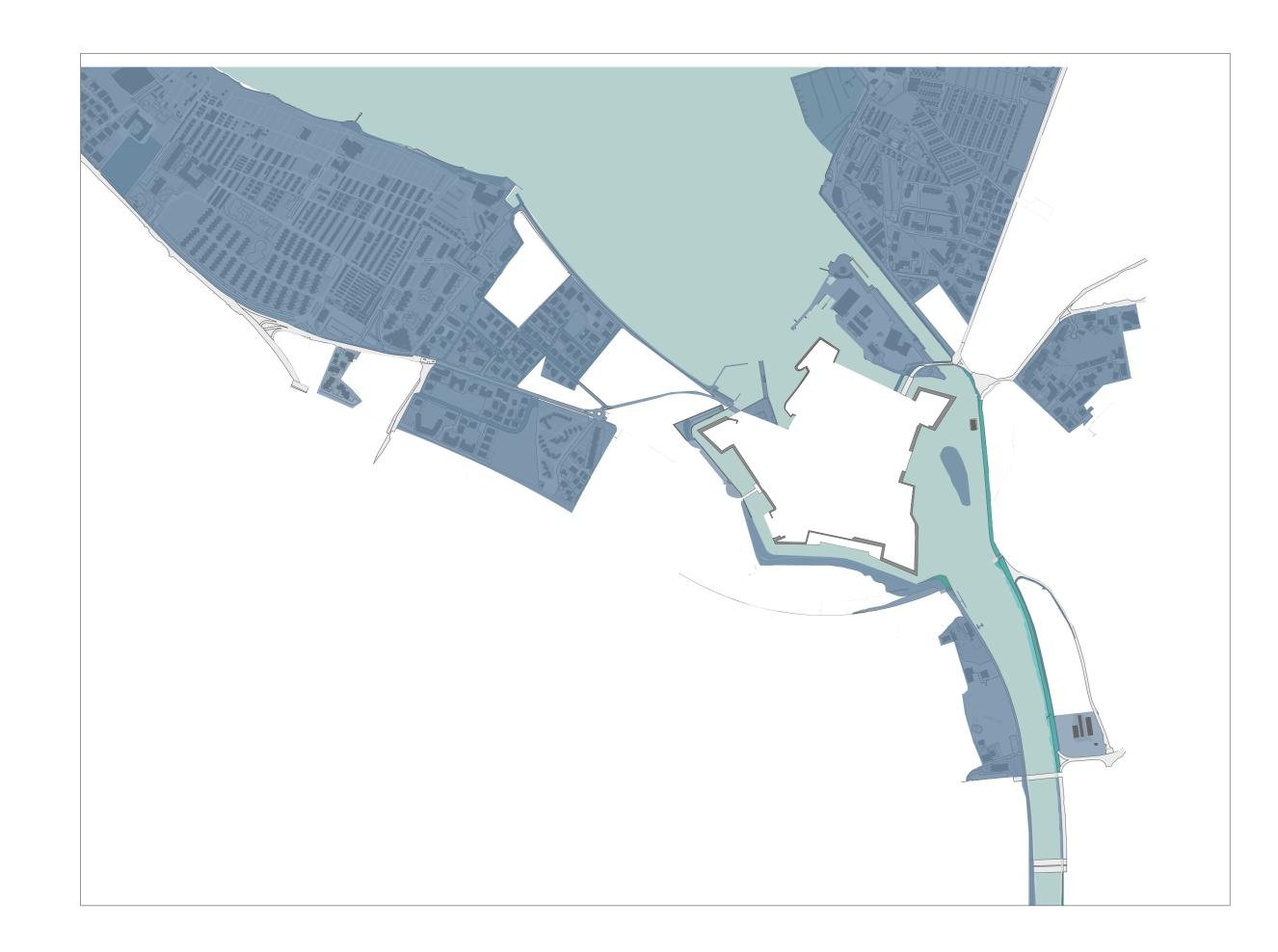
## Concept plan

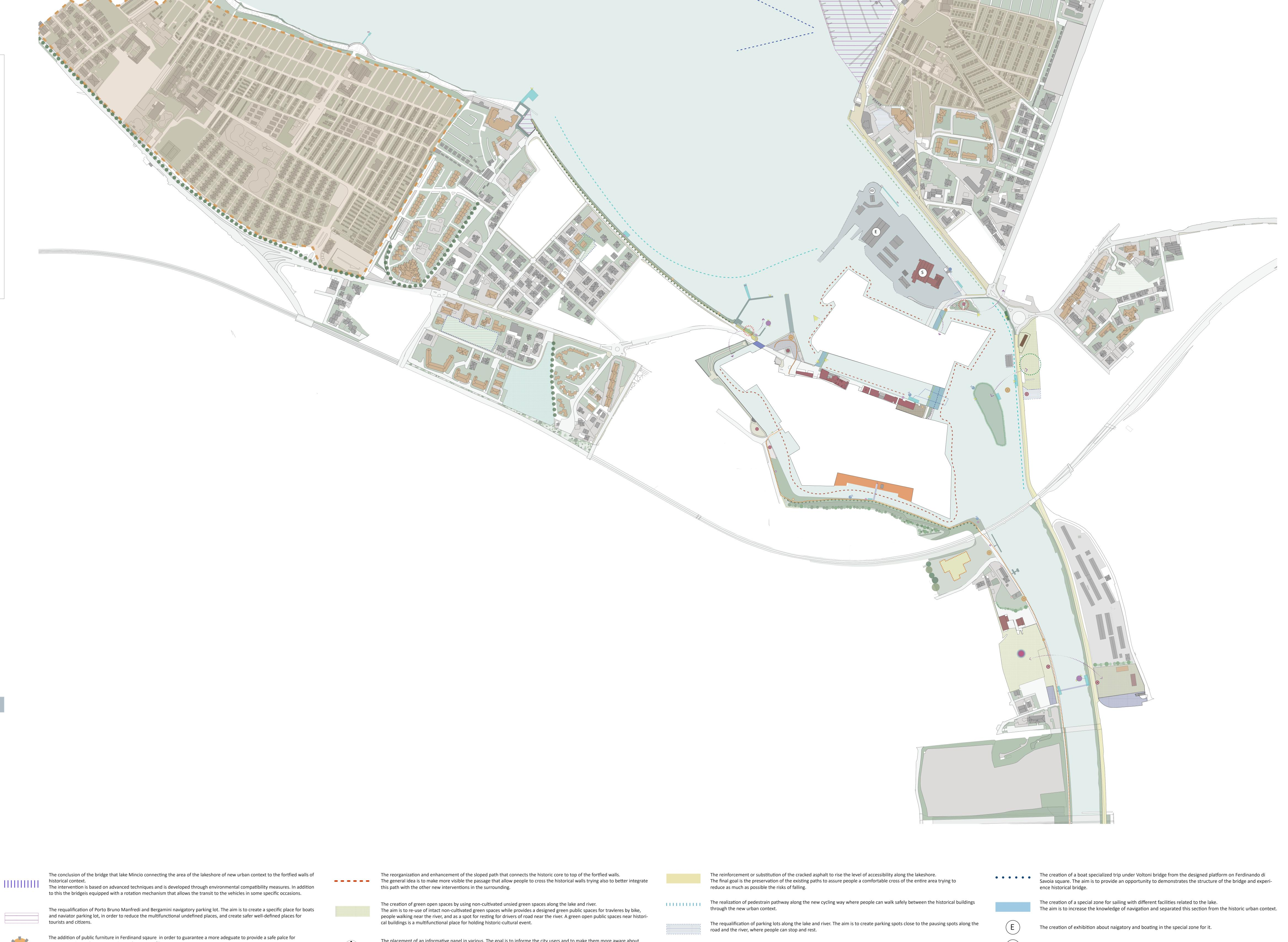
Lake and river Sc: 1.2500



Water always plays a dominant role in Peschiera del Garda, whether in the past or today.

Nowadays, the lake and the river are the main purposes of tourist's attraction to this city. However, based on the tourist accommodation and facilities, the city does not provide suitable urban public spaces, and ser-

In the layer of "lake and river" will provide concepts and solutions for a better urban planning for public.



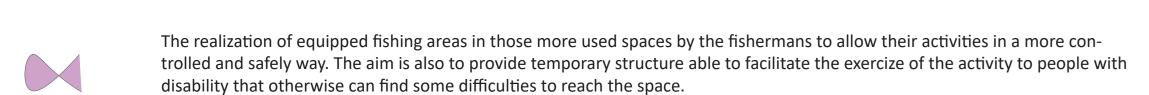
## Plan legend

vices.

Tourist accommodation Shop and commercial buildings

\_ \_ \_ \_ Surf navigation of Garda lake

## To be define



The creation of a panoramic docking to enjoy the open landscape and some particular points of attraction to live a sensorial experience surrounded by the water of the lakes. The aim is to create new points of inclusion where people can stay and have a point of rest with a better visual connection to the river.

The preservation of the existing trees which constitute the structure of the lakeshores and have a fundamental role in the park • • • • ecosystem. The aim is to assure a constant maintenance and care of the trees in order to have more adequate green spaces.

The strengthening of the existing lighting system along the bike lane to allow a better fruition of the path with more awareness • • • • • o o o o o and safety. In this way the path is always well highlighted and people are invited to use the lakeshores not only in the sunny days but also during the dark hours.

The realization of some platforms along the lakeshore, in order to provide a safe place on the river. The aim is to create new points of inclusion where people can stay and have a point of rest along the bike and pedestrian lane.

The realization of some platforms along the lakeshore specifically for the boats, where people are not able to go on them just for visual attraction of the lake. The aim is to create a safer platforms for the travelers and pedestrians.

> Requalification of pedestrian pathway on the Voltoni bridge and Canale di Mezzo. In order to provide a wider, safer connection to the historical context for the pedestrians

Requalification of pedestrian pathway on the Voltoni bridge and Canale di Mezzo. In order to provide a wider, safer connec-

pausing, resting and communicating in the center of historic context. The aim is to make people can spend time in the center of historical context, and appreciate the lakeshore, historical

The maintenance of public furniture along the existing in the square after the recent restoration, in order to guarantee a more adeguate public place in center of historical context to the people who pass through the area. The aim is to preserve as much as possible these elements that are constantly exposed to the passage of time

buildings arround not just as a transit area but as a place where people can meet and enjoy the view.

The realization of bicycle stops along the new bicycle path. The stops are situated in the buildings with high historical values, in the designed urban squares and public spaces, designed urban hubs. The aim is to provide a place to attract traveler to the history and identity of the city while they can rest and have a break.

The reinforcement of exsiting bike lane (Mantova-Peschiera del Garda). The goal is to stregth as much as possible the green mo-

new bike lane is thought in connection with the existing one to make the mobility system more stronger. The creation of urban public green spaces in new urban context, where can be a connection between tourists accomodation

bility in the city and in particular this relationship between history and landscape, culture and new sustainable principles. This

The placement of an informative panel in various. The goal is to informe the city users and to make them more aware about what they can find in that specific area of the city, trying to encourage them in the experience of it.

The creation of open urban place where is able to enhance the historic-cultural quality as a connection node between historical elements. The goal is the valorization of history through the landscape in an innovative way.

The improvement of bicycle shop repairing spot near the river. In order to create a spot for travelers a safer trip which encourage

The restoration and reuse of abandoned building along the river, and creat bars, small shops. In order to provide travelers their

service purposes. The aim is to provide a safer road trip for the travelers and encourage them to use slow mobility more. The creation of camper parking lot in an intact urban space situated in the tourists accommodation's zones. The aim is to create a touristic zone in the city with a proper access to historical buildings and the lake.

The restoration and reuse of abandoned building along the river, and create resting spot and buildings with recreational and

The creation of square in the connection node of historical context and the new urban context with the view of Garda lake. The aim is to valorize the connection node with multifunctional pausing spot. where provides resting place, bicycle stop and

The valorization of connection node between historical and new urban context. The aim is to emphesize on two different context and create a suitable connection between them. So that, identity and history of the city can be transmitted more fluid to the new urban context.

The realization of pedestrian pathway all along the lake and river in order to provide an opportunity for people to experience the history and identity of the city through nature. • • • • • The vegetation of trees as the divission of spaces with different functions. Exsiting lines of trees arround the office building

The creation of a green platform on fortified walls where connect new urban of historic context through the Mincio river. The aim is to requalification of unused green spaces among the fortfied walls, create a connection between new and historic context, and provide a visual connection from top of fortfied to the new urban area.

The creation of shops in different part of city arround the lake and river.

The placement of strategic panoramic views inside on the fortified wall in order to have a visual connection to the lake and new urban context.

The requalification of Isola dei Terrai, and preserve it's nature. The valorization of important roads close to the river and the lake. The aim is to provide a safer and more suitable roadway for people and encourage them to visit the historical buildings.

The regulation of existing activities and introduction of new activities on mobile boats: Boat trip for historic purpose: special pathway arround the historical city in order to see the fortfied walls structure, which increase historical knowladge while having a boat trip in the river.

Boat trip for commercial purposes: specific pathway on the river and like face to the road where there are designed square with shops, also along the new urban context where there are commercial spaces.



tion to the historical context for the pedestrians

and climate changes.

them to use bike more.

sepreated it from other historical spaces.