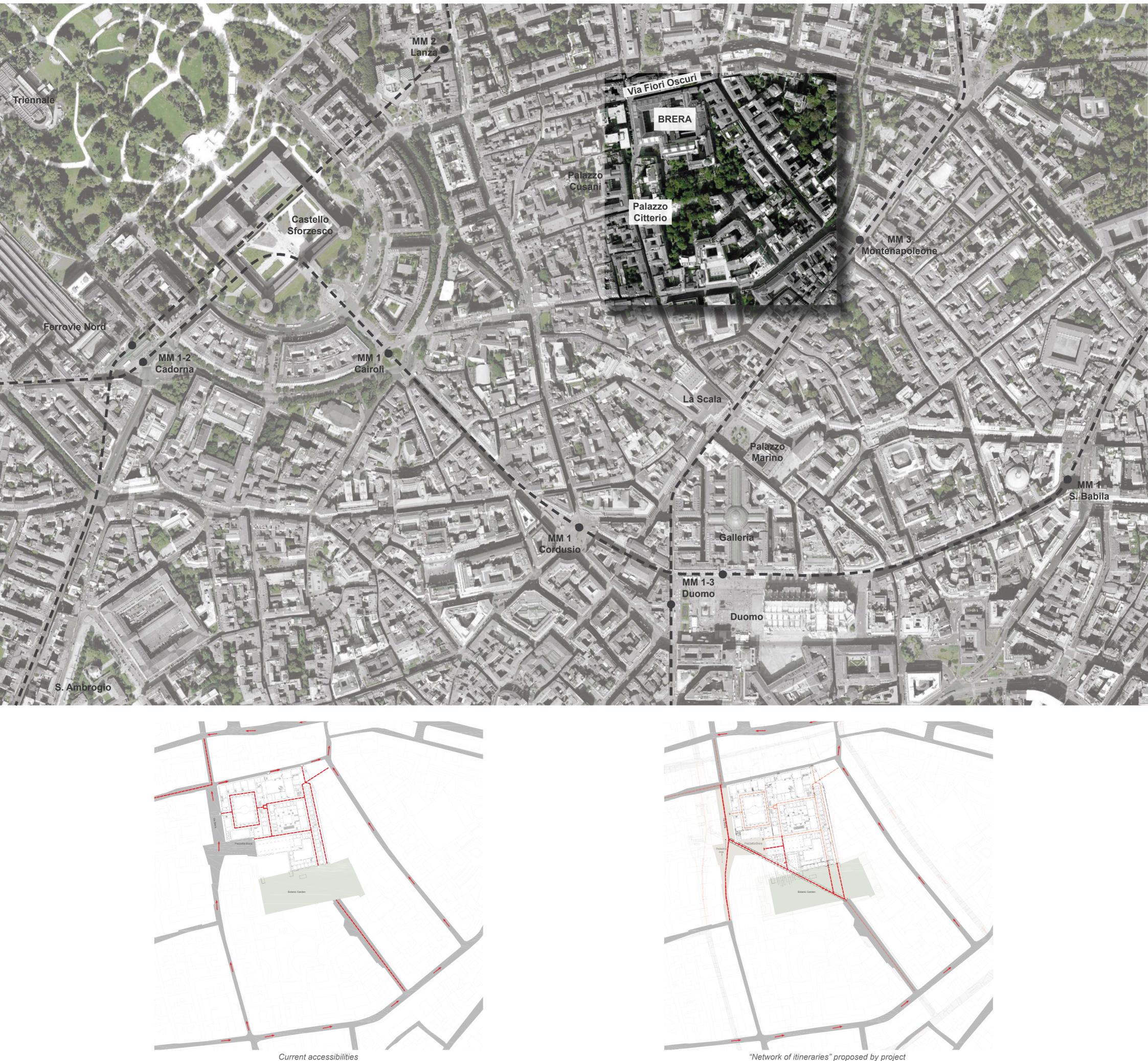


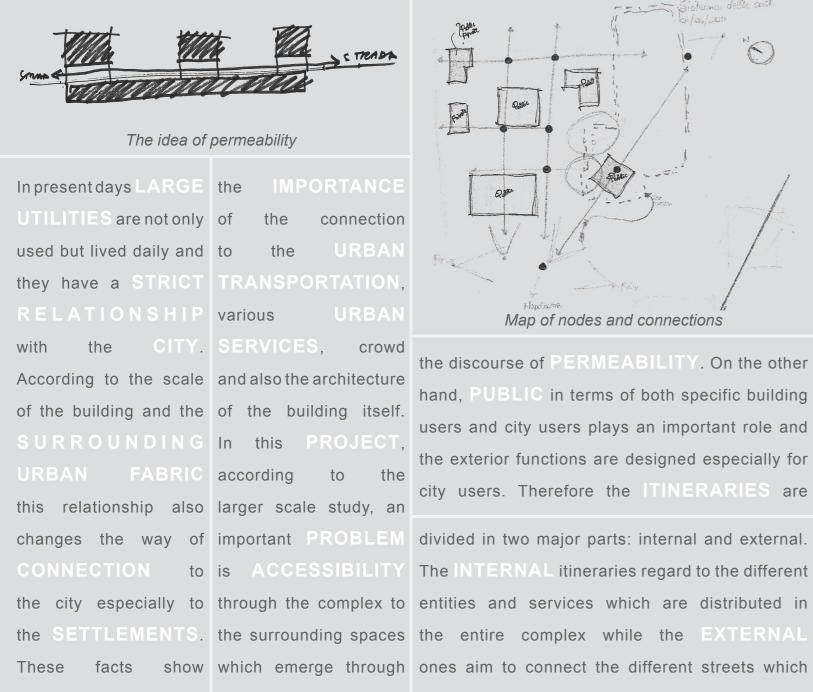
02 corography 1:2500



"Network of itineraries" proposed by project



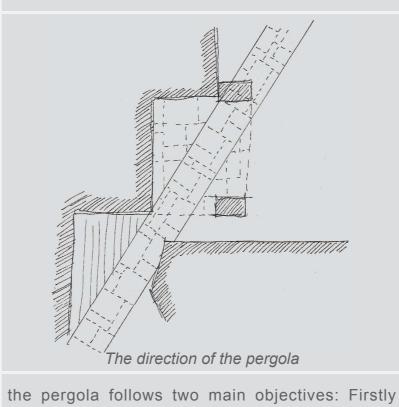




especially through the use the building as Gabba and Strettone and in the other direction does not want to pass Botanic Garden. The 'passer-by'. In order to passing through a long PERGOLA connects through the building. SPATIAL ASPECT achieve this integration the Strettone to Piazzetta Brera toward the north The importance of of the complex has the project provides west of the Botanic Garden. The positioning of the

notable influence on the a "NETWORK OF local area in sense of ITINERARIES" which occupation of territory. connects all surrounded Therefore, it required street through the palace studying its permeability and Botanic Garden. in order to make a perfect The exterior part of NTEGRATION this network, starts with the city and this from Botanic Garden in will be fruitful if it is the southern side and accessible not only by goes in two directions: the building users but in one direction toward

Sketch of literary cafe

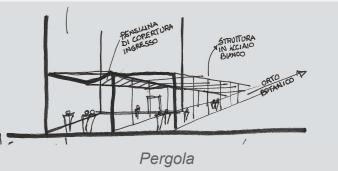


REA in Via Brera is because of main ENTRANCES. In the proposed project they are defined in two divisions: one of

The position of literary cafe with respect to the botanic garden

them which come from entrance of PINACOTECA. Regarding to Via Brera to Honor the "network of itineraries" which is explained Yard (Corte d'Onore) above, all functions are easily accessible by becomes the ingress entering from any ingress and it EXTENDS of the TEMPORARY the ACCESSIBILITY to all entities inside.





it defines a clear and PERCEIVABLE ROAD from which the main exterior components like sculpture garden and literary café come out and secondly it make a shortcut between Strettone and

Student: Omid Vernoos, 752100

BRERA IN BRERA