

BUILD UP SPACE



**RESERVE AREAS** 



HISTORICAL GRID



INFRASTRUCTURE



OROGRAPHIC CONFORMATION

TRACES

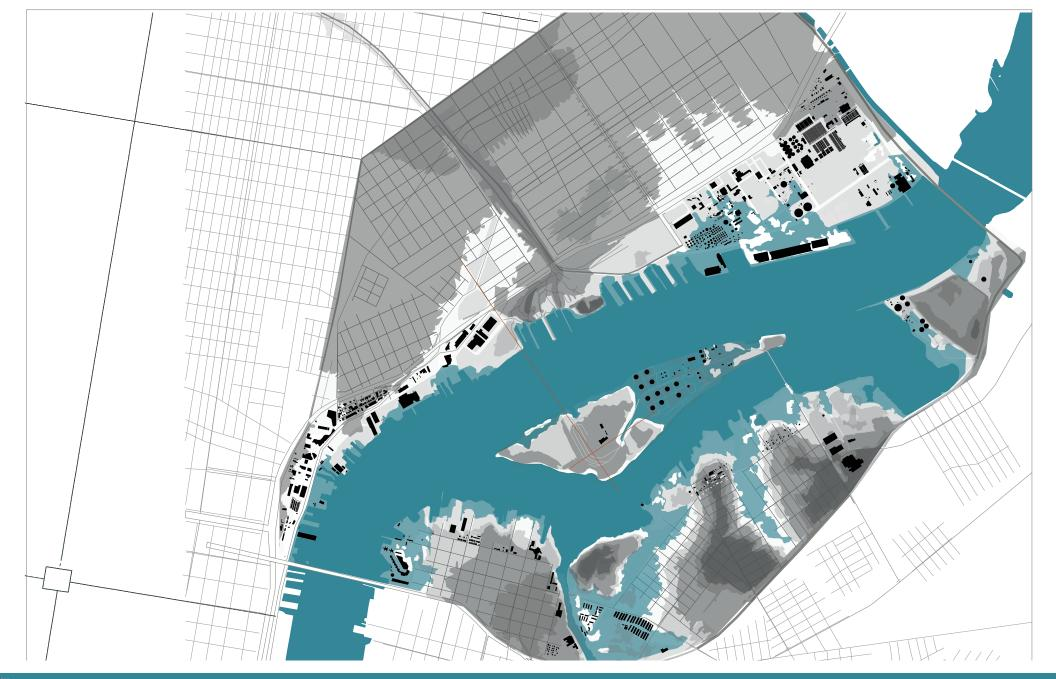




FLOODING AREAS



VACANT LANDS



POLITECNICO DI MILANO Scuola di Architettura e Società Master in Architecture Academic year 2014/2015

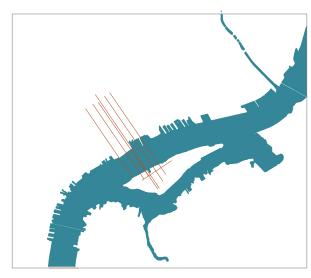
## STRATEGICAL FRAMEWORKM ACTIONS



BUILD UP SPACE demolition/reusea



**RESERVE AREAS** maintenance



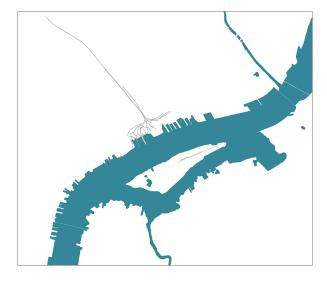
HISTORICAL GRID memorial use



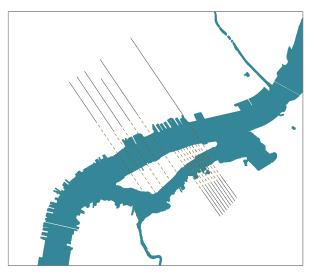
INFRASTRUCTURE reordering and improvement



OROGRAPHIC CONFORMATION response



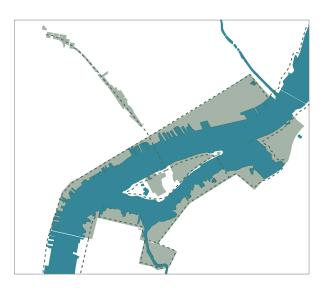
TRACES recovering



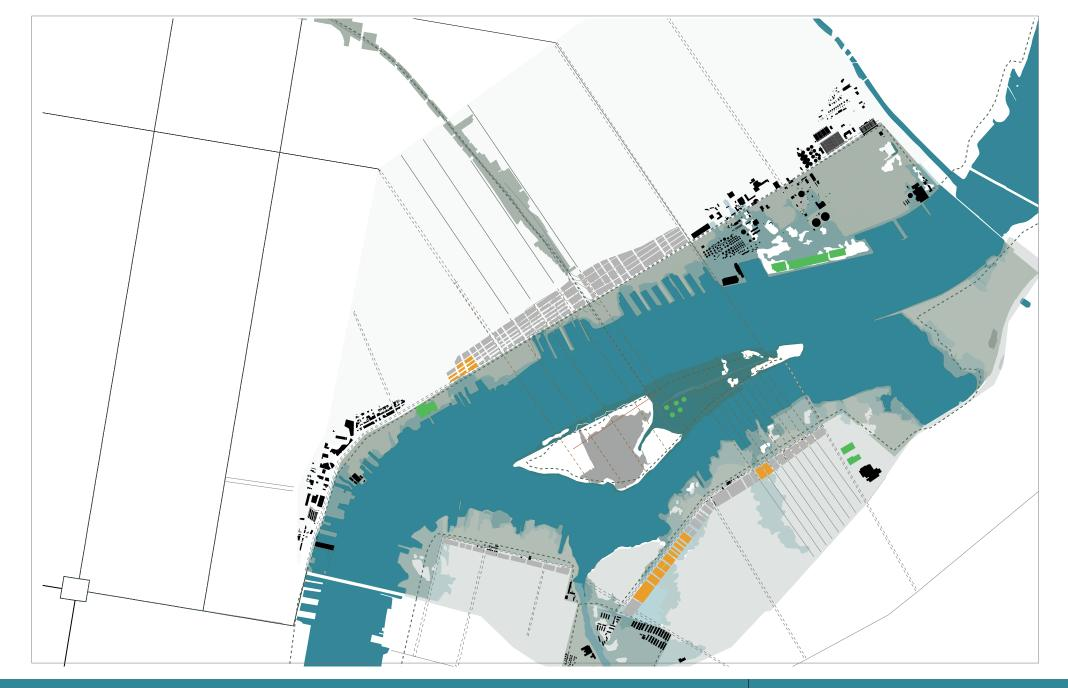
GRID intersection/extension



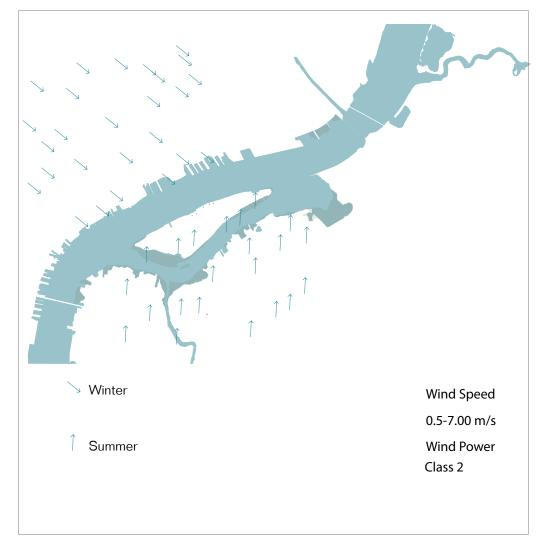
FLOODING AREAS adataptation/transformation



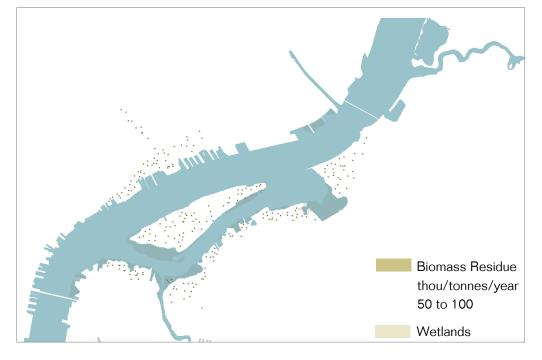
VACANT LANDS consolidation

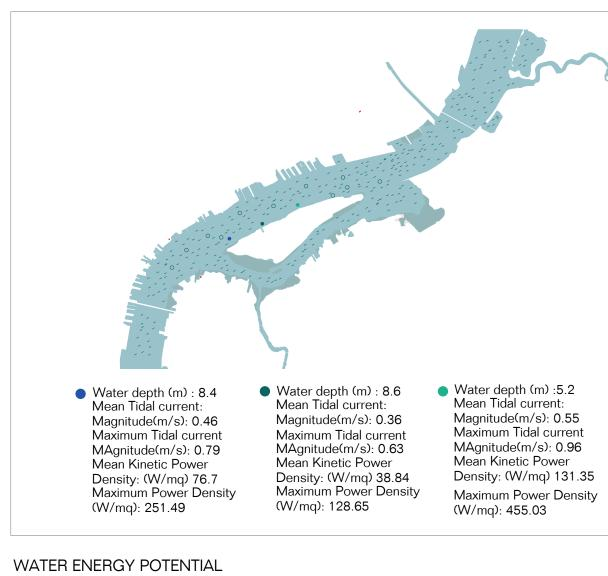


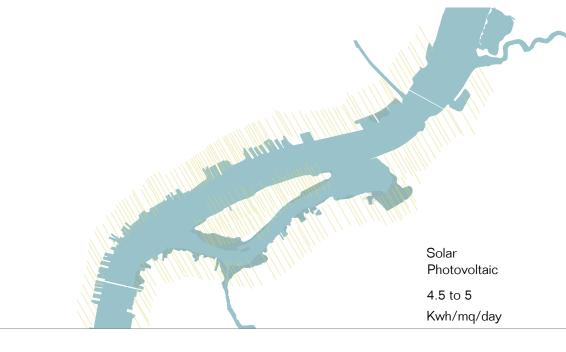
REDEFINING PETTY ISLAND Designing a development park for a neglected area in the Delaware River Supervisor: Prof. Andrea Oldani Candidate: Helena Doss



WIND ENERGY POTENTIAL

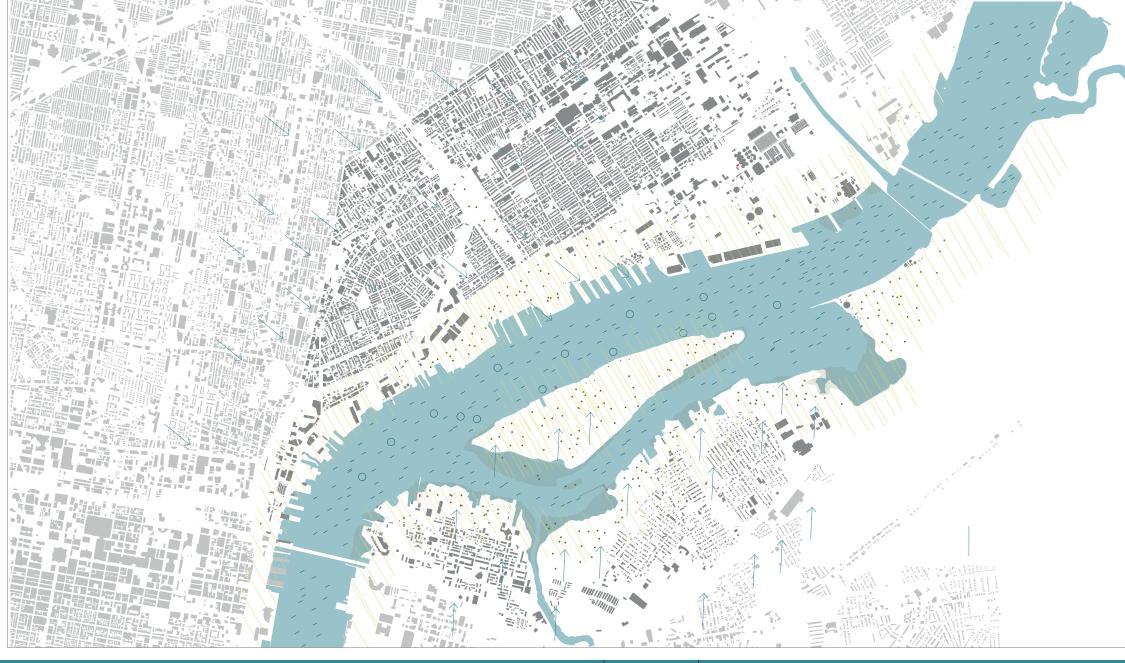







BIOMASS RESIDUE

SOLAR ENERGY POTENTIAL





3