
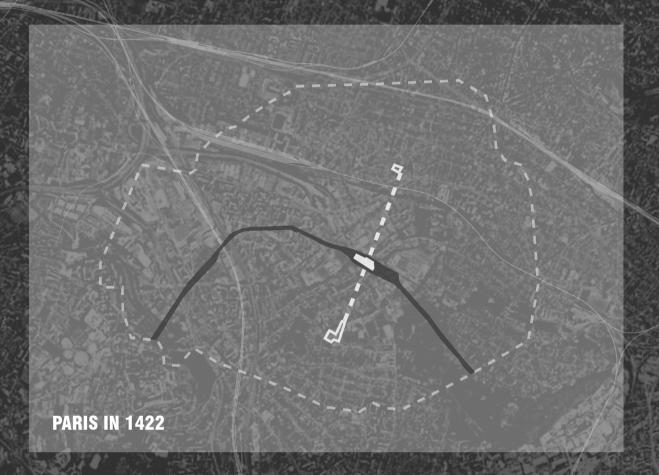
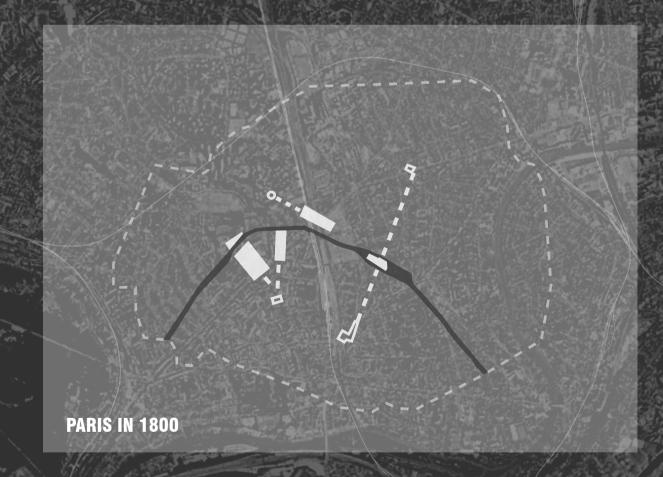
## CITY: SEINE AND CITY GRID

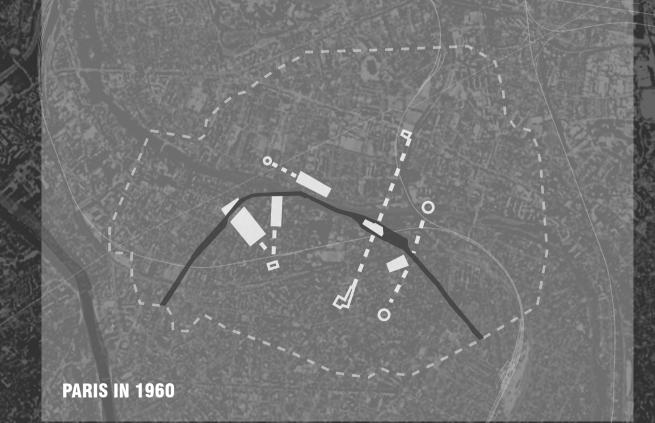
PARIS IS FOUNDED ON THE SEINE. FROM THE FOLLOWING DIAGRAM WE CAN SEE THAT THE PARIS CITY GRID ORIGINATES FROM THE SEINE, AND THE GEOMETRIC RELATIONS BETWEEN PARIS AND THE SEINE DEFINE THE PARIS CITY PATTERN. NOW THE ORIGIN OF THESE GRIDS IS ALSO THE MAIN ENERGY GATHERING PLACE. WE HOPE TO RESPECT THIS URBAN TRADITION AT THE PROJECT SITE AND DESIGN A PUBLIC PLACE THAT CONNECTS THE TWO PARTS OF THE CITY. THIS PROJECT IS ALSO AN IMPORTANT GATHERING POINT FOR PARIS IN THE FUTURE.

## **EVOLUTION OF PARIS GRID**











--- IMPORTANT NODE

1. PARC ANDRÉ CITROËN / 2. MAISON DE LA RADIO / 3. JARDINS DU TROCADÉRO / 4. TOUR EIFFEL / 5. CHAMP DE MARS / 6. ESPLANADE DES INVALIDES / 7. GRAND PALAIS / 8. JARDINS DES CHAMPS-ÉLYSÉES / 9. JARDIN DES TUILERIES / 10. MUSÉE DU LOUVRE / 11. ILE DE LA CITÉ / 12. JARDIN DES PLANTES / 13. PORT DE L'ARSENA / 14. LE SITE FRANÇOIS-MITTERRAND / 15. PARC DE BERCY